



Belfast Metropolitan Transport Plan 2035

Overview

28 June 2023

Contents

- BMTP background
- Overview of approach
- Delivery timescales and phasing
- **BMTP Launch**
- Draft Vision, Objectives and Guiding Principles
- Ongoing work











BMTP Background





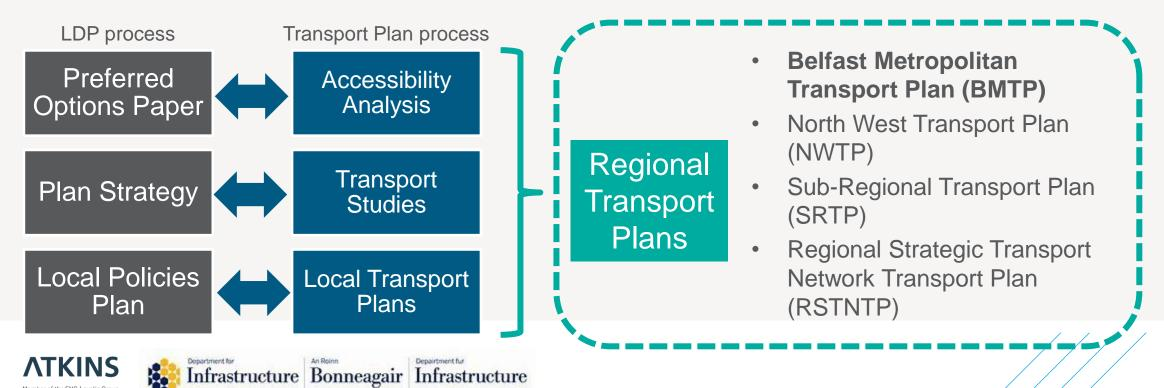




Background

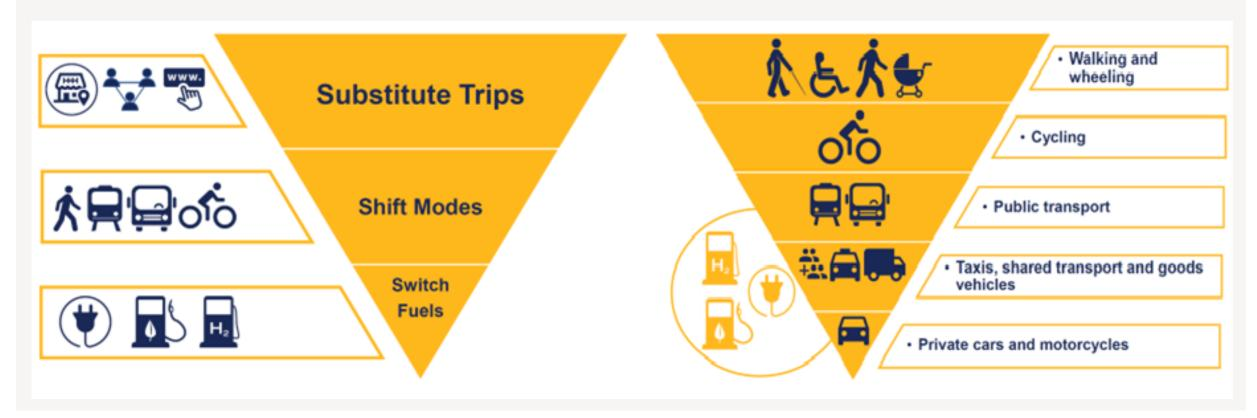
A new suite of Transport Plans is being prepared to set out the framework for transport policy and investment decisions up until 2035.

The Transport Planning process is being carried out in parallel with the Local Development Plan (LDP) Process.



Doing Things Differently

Climate Change - Societal Change - Energy Change - Constrained Budgets









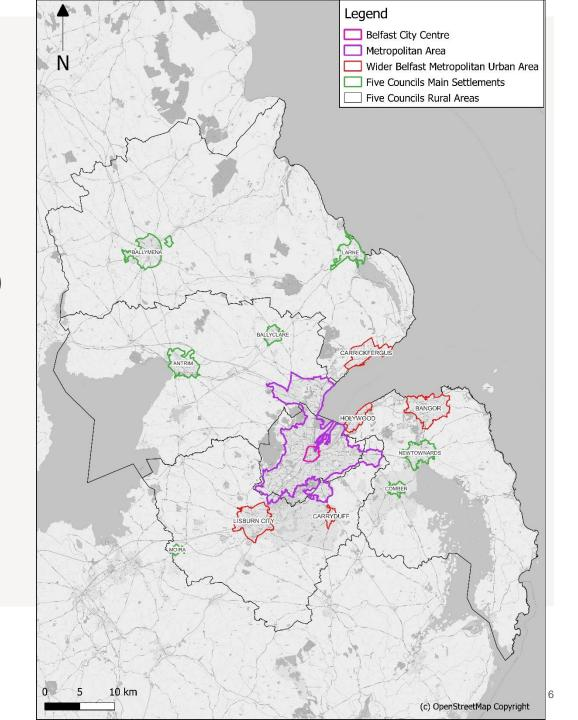




BMTP focus

The BMTP area covers:

- Antrim and Newtownabbey Borough Council (ANBC)
- Ards and North Down Borough Council (ANDBC)
- Belfast City Council (BCC)
- Lisburn and Castlereagh City Council (LCCC)
- Mid and East Antrim Borough Council (MEA)







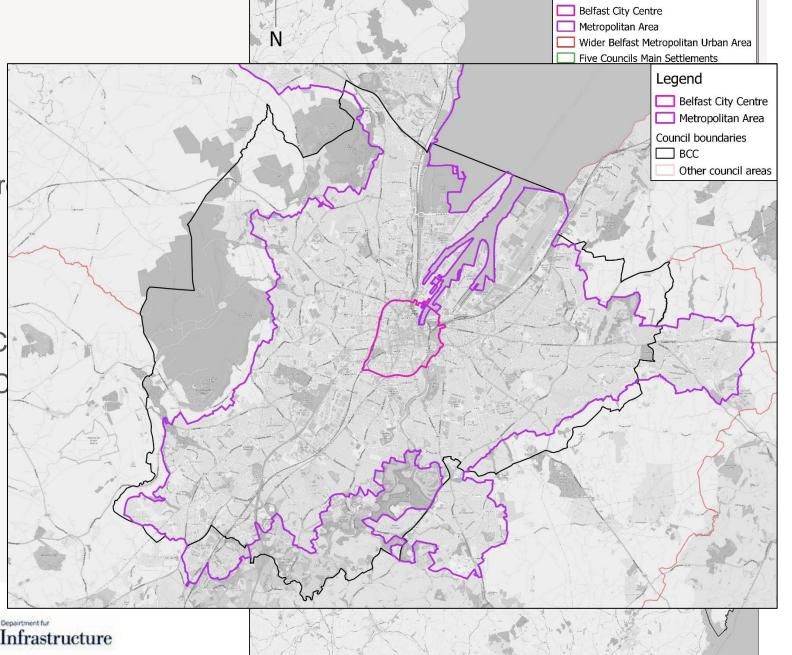




BMTP focus

The BMTP area covers:

- Antrim and Newtownabbey Bor (ANBC)
- Ards and North Down Borough
- **Belfast City Council (BCC)**
- Lisburn and Castlereagh City C
- Mid and East Antrim Borough C















Legend

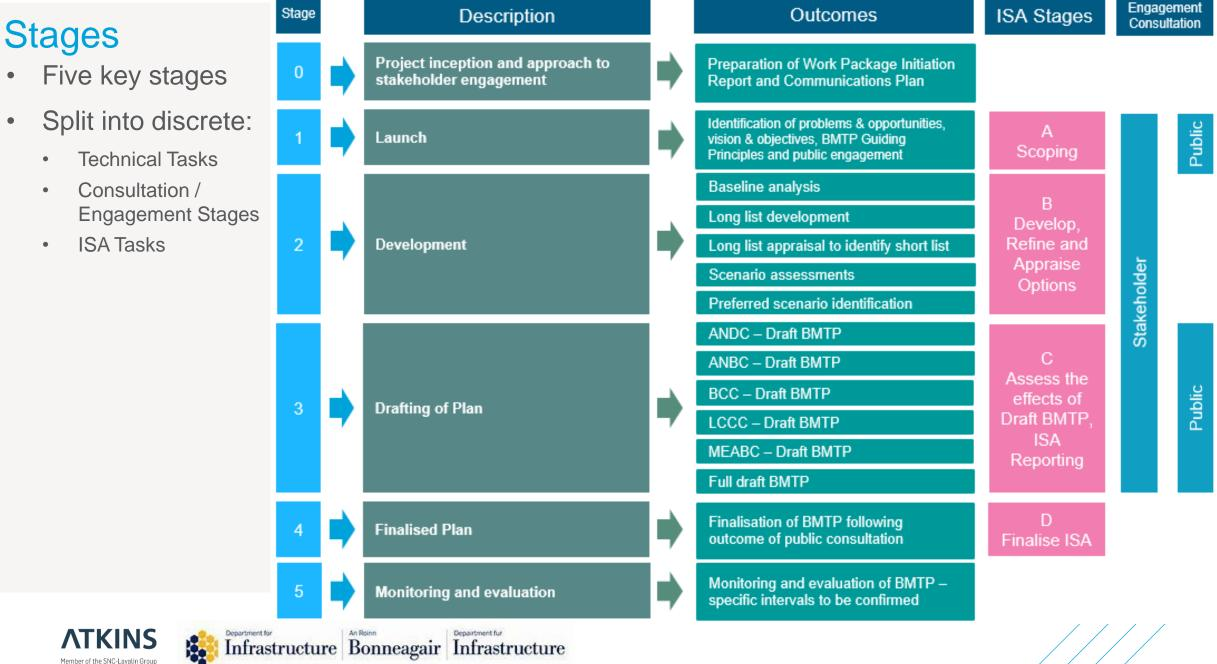
Overview of approach















Delivery timescales and phasing









Delivery timescales and phasing

- The BMTP will be delivered in iterative phases, linked to the five council's LPP publication timescales
- The first draft BMTP will set out all of the key aspects associated with the transport network and local interventions for the Belfast City Council area and is anticipated for publication in 2024.
- Successive drafts will provide the evidence base the 'five councils' required to support their LDP LPP, with the final, complete BMTP anticipated for publication in 2026.







BMTP Launch









Launch purpose and content



First public engagement exercise will be undertaken in August.

The purpose is to:

- Raise awareness of the BMTP
- Ascertain the views and opinions of members of the public and stakeholders on the planned direction of the BMTP (draft Vision, Objectives and Guiding Principles)
- Gain insights into transport problems and opportunities for consideration during baselining and optioneering

Delivered online, hosted on dedicated Dfl webpage, with views captured in an online survey. Offline materials will be available on request.









Draft Vision, Objectives and Guiding Principles

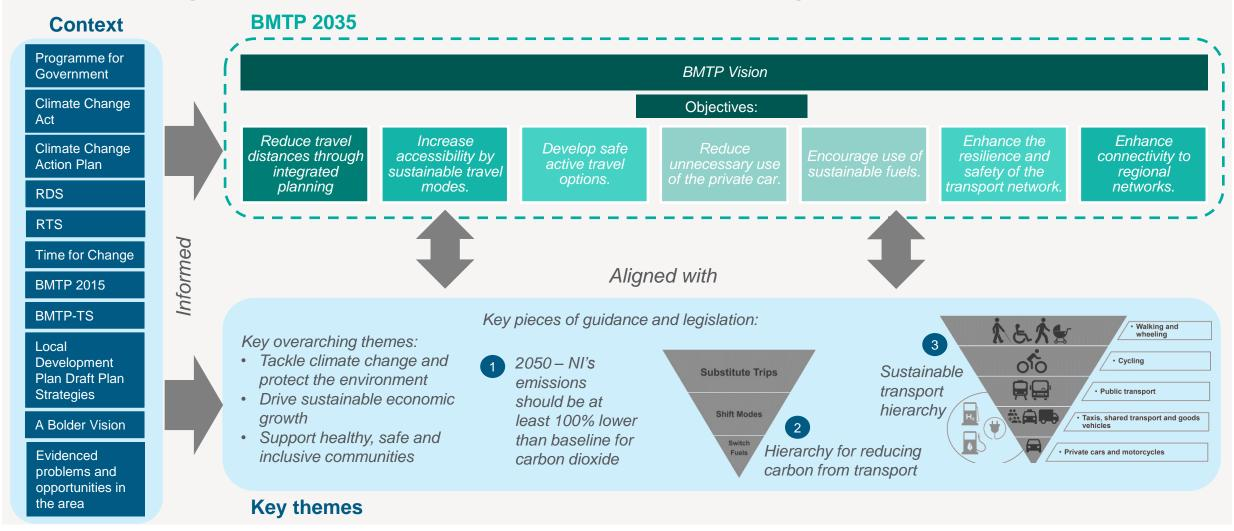








Drafting the Vision, Objectives and Guiding Principles for the Plan











Drafting the Vision, Objectives and Guiding Principles for the Plan

Vision

Deliver an integrated Plan to enhance and re-balance transport networks in favour of sustainable, efficient modes, which connects communities creating an attractive, inclusive and safe economic region for all by delivering carbon reduction, improving air quality, enhancing the built and natural environment and facilitating healthy and sustainable travel choices over unnecessary private car travel.

Objectives

Reduce travel distances by promoting safe, inclusive and connected neighbourhoods, supported by integrated planning.

Deliver a reduction in carbon emissions by increasing accessibility for all to jobs, services and recreation by sustainable travel modes.

Promote healthy and inclusive communities by developing safe active travel options that respect the local built and natural environment.

Reduce unnecessary use of the private car by implementing effective demand management measures.

Improve air quality and the environment by encouraging the use of sustainable modes and vehicles which utilise sustainable fuels.

Enhance the resilience and safety of the transport network to support the economy and meet the challenges of climate change.

Support the efficient, sustainable movement of goods and people and enhance connectivity to regional networks including access to ports and airports.









ATKINS

Drafting the Vision, Objectives and Guiding Principles for the Plan

√ Carefully planned provisions for

> loading and unloading

Category	Definition
People places	Neighbourhood areas including
	residential streets that prioritise
	active travel
Traffic free	Traffic-free transport route
routes	facilitating active travel
	connections, including along
	greenways and blueways
People and	Mixed use places that serve the
movement	local community
places	
City and town	Destination people places that also
centres	facilitate high volumes of access
	movements
Connecting	Routes that facilitate connecting
movement	movement into urban areas
routes	
Quality mass	Routes that facilitate high volume
movement	movement into urban areas,
routes	focused on public transport
Strategic	Routes that facilitate movement
movement	between the local and regional
routes	strategic network














Connecting movement places







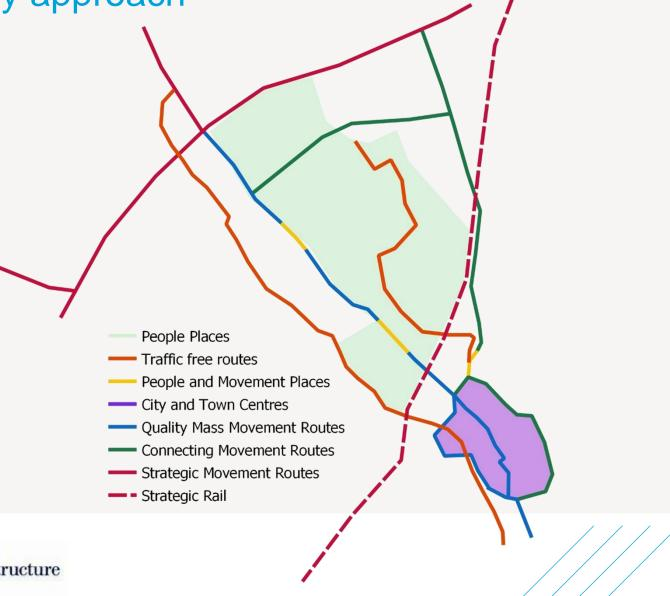
Quality mass movement routes

crossing facilities ✓ Loading and unloading restrictions

Transport network hierarchy approach

The seven guiding principle categories will be applied to the transport network across the BMTP area in order to identify priorities by travel mode and geography.

It will also assist decision makers in terms of which modal intervention shall be prioritised on which elements of the transport network.











Ongoing work









Ongoing work

- Preparing for public Launch exercise, planned for mid-summer.
- Ongoing technical baselining and optioneering, currently focused on Belfast city centre and wider Metropolitan Area.
- Ongoing stakeholder engagement.
- Planned publication of draft BMTP to support BCC's LPP in 2024.







